

Safe Clean Water Program


Q2 Report: Watershed Coordinator

Santa Clara River Watershed Area November 3, 2022

Today -

- Highlights Quarter 2 Year 2
- "Quarter 2" covers Aug Oct
- Upcoming

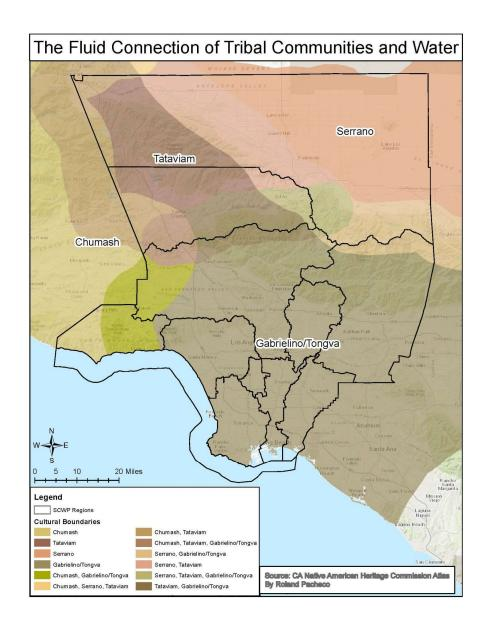




Land & Water Acknowledgement

The geographic area represented in the Santa Clara River Watershed Area is the unceded ancestral lands and waters of the Tataviam, Chumash, Serrano and Tongva people, the original stewards of this land. We honor their elders both past and present for their exemplary respect for Water.

Through our work, we seek to lift up the stories, culture and community of these California Native American Tribes, and all indigenous people living in the watershed.



Our Role:

- Project Guide
- Connector
- Educator



Los Angeles County Safe, Clean Water Program Watershed Coordinator

Strategic Outreach and Engagement Plan 2022-2023



The Santa Clara River Watershed Area Steering Committee

TreePeople

(Approved July 7, 2022)

Role: Project Guide

- Leverage WaterTalks
- Rural Water Supply Reliability
- Arundo Mapping and Removal



Role: Project Guide

- Acton Flooding Multi-benefitSolutions
- Tataviam Land Conservancy
- Others



Role: Connector

- Invasive species removal
- Education & Workforce

 Development
- SCV Environmental Coalition




Role: Educator

- 2022 River Rally
- Tribal Allyship
- Farmers Markets
- Surveys









Quarter Two: By the Numbers

-Meetings / Interviews: 46

- Site Visits:

- Funder Meetings: 4

-People Engaged: 1,500

Upcoming – Q3

- Agency & Electeds Workshops
 - www.watershedhealth.org/watertalks
- Application to Strategic Growth Council

Thank You





Questions? Discussion?

