

LOWER SAN GABRIEL RIVER WATERSHED AREA STEERING COMMITTEE

Watershed Coordinator Update



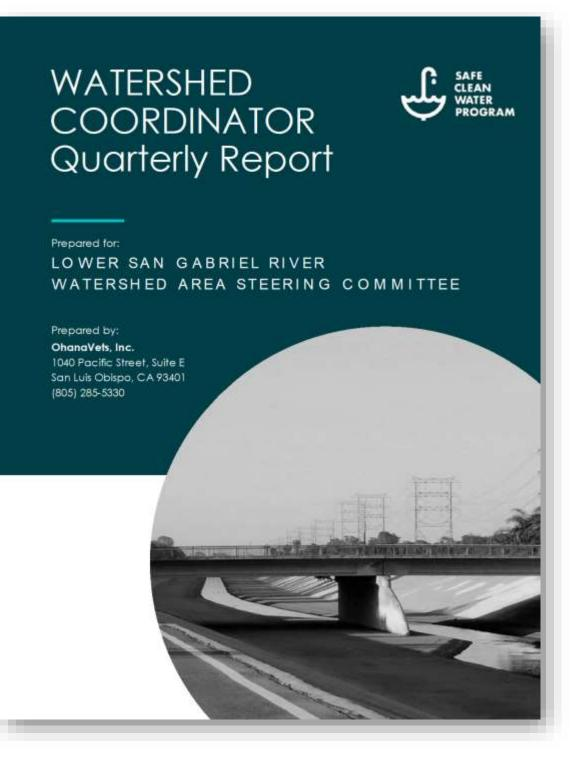


November 9, 2021



* Ohana VETS *

LOWER SAN GABRIEL RIVER WATERSHED AREA STEERING COMMITTEE



July 1, 2021 through September 30, 2021

A. Detailed Progress Report

Task #	Task	Total Task Level of Effort (from workplan)	LOE this quarter	Accumulated LOE to-date (from monthly reports)		
1	Facilitate Community Engagement	12%	17%	30%		
2	Identify and Develop Project Concepts	9%	6%	14%		
3	Work with Technical Assistance Teams	6%	6%	5%		
4	Facilitate Identification and Representation of Community Priorities	13%	8%	7%		
5	Integrate Priorities through Partnerships and Extensive Networks	15%	12%	8%		
6	Cost-share Partners	4%	6%	4%		
7	Leverage Funding	10%	3%	5%		
8	Local Stakeholder Education	15%	21%	11%		
9	Watershed Coordinator Collaboration	17%	19%	16%		
	Overall	100%	100%	100%		



LOWER SAN GABRIEL RIVER WATERSHED AREA STEERING COMMITTEE

WATERSHED COORDINATOR Quarterly Report



Prepared for:

LOWER SAN GABRIEL RIVER WATERSHED AREA STEERING COMMITTEE

Prepared by: OhanaVets, Inc. 1040 Pacific Street, Suite E San Luis Oblspo, CA 93401 (805) 285-5330



July 1, 2021 through September 30, 2021

A. Engagement Meetings Held or Attended

	Meeting or Event	Date	Summary of Meeting or Event	Stakeholders Engaged	Held or Attended?	Attachments #
1	LSGR WASC Meeting	7/13/21	Final SOEP presented & vote.	WASC Leadership	Attended	B-1
2	LSGR WASC Meeting	8/10/21	SOEP planned events/strategies	WASC Leadership	Attended	B-2
3	LSGR WASC Meeting	9/14/21	WC update	WASC Leadership	Attended	B-3
4	LA County SCWP	7/28/21	SOEP lessons learned	Region and 12 WCs	Attended	
5	LA County SCWP	8/26/21	Tech Resources Program	Region and 12 WCs	Attended	
6	LA County SCWP	9/30/21	Project Pipelines	Region and 12 WCs	Attended	
7	Whittier Summer Concert	8/13/21	Public Education Event	Local community	Held	B-4



LSGR – LA COUNTY SCWP TASKS

1. FACILITATE COMMUNITY ENGAGEMENT IN SCWP



2. IDENTIFY AND DEVELOP PROJECT CONCEPTS



3. WORK WITH TECHNICAL ASSISTANCE TEAMS



4. FACILITATE IDENTIFICATION AND REPRESENTATION OF COMMUNITY PRIORITIES



5. INTEGRATE PRIORITIES THROUGH PARTNERNSHIPS AND EXTENSIVE NETWORKS



6. COST-SHARE PARTNERS



7. LEVERAGE FUNDING



8. LOCAL STAKEHOLDER EDUCATION



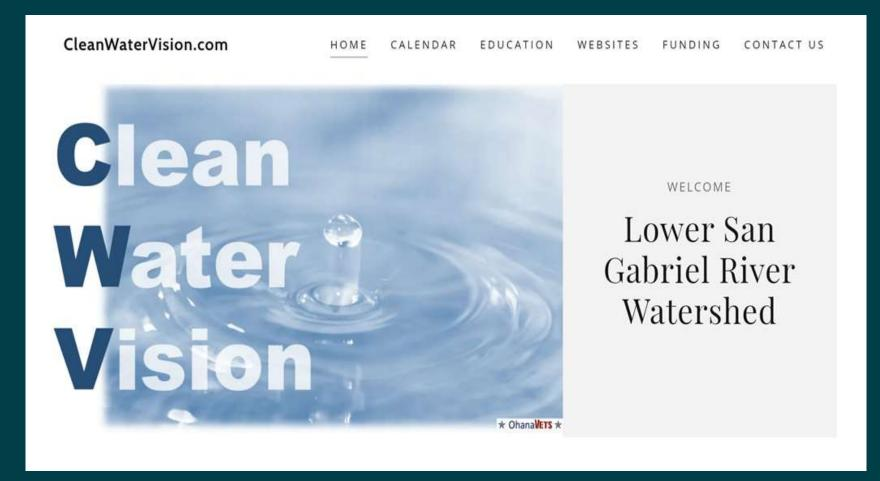
9. WATERSHED COORDINATOR COLLABORATION





CLEAN WATER VISION

OhanaVets' Clean Water Vision web site Home Page (<u>CleanWaterVision.com</u>) has been set up to accommodate specific Lower San Gabriel River Watershed information and to work in concert with the Safe Clean Water Programs web site.

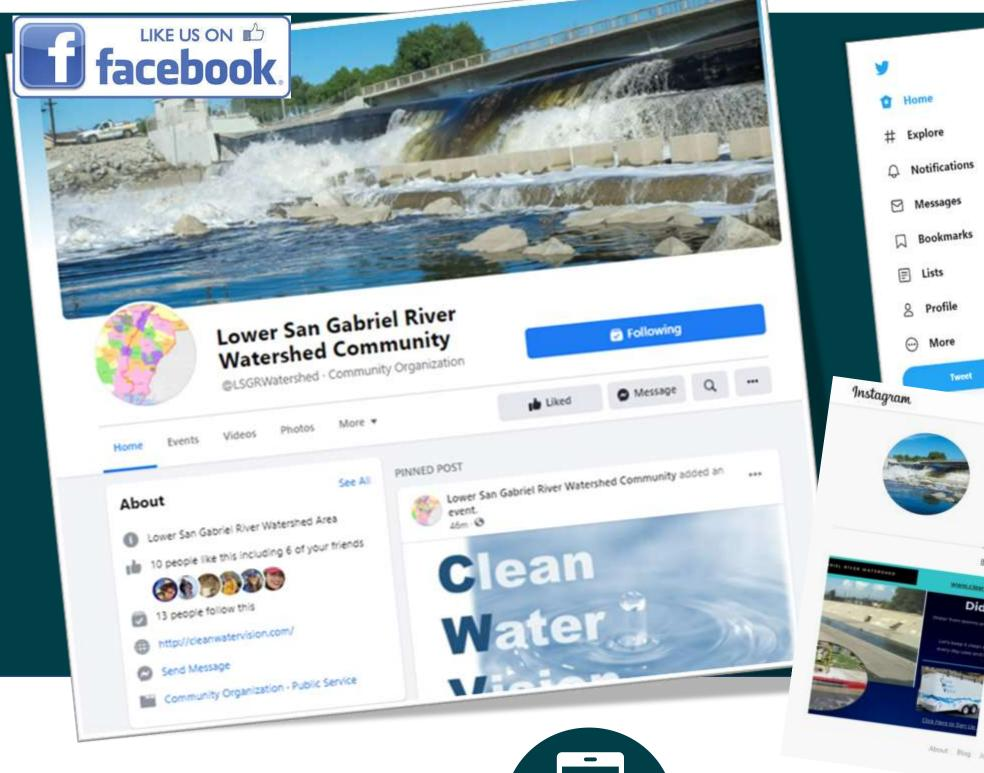


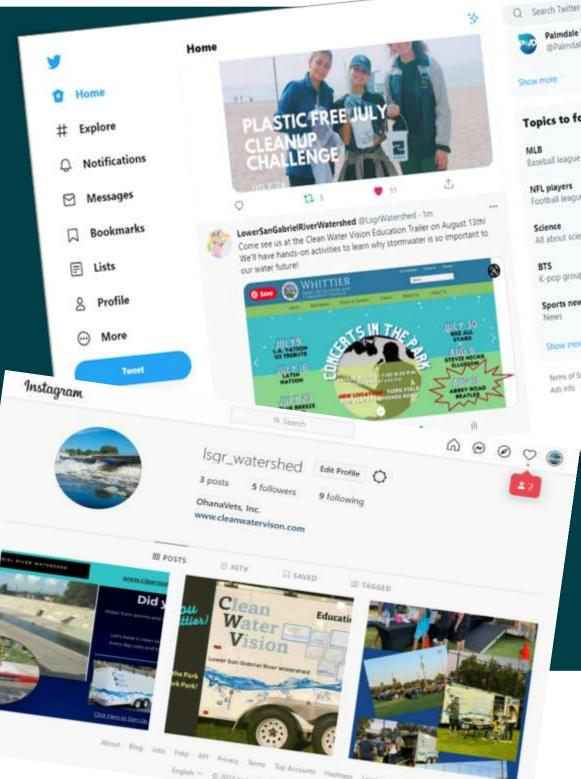
Our site does not duplicate information, but rather provides the links to the following information:

- Safe Clean Water Program (SCWP) Home Page
- Lower San Gabriel River Watershed Area of the SCWP
- Lower San Gabriel River Watershed Area list of approved projects



LSGR WASC – Social Media Outreach





* Ohana VETS *

Palmdale Wate @PalendaleH20

Follow

Follow X

Follow X

Follow X

Follow X

(Follow) X

Show molt

Topics to follow

MLB Baseball league

NFL players Football league plays

Science At about science

BTS K-pop group

Sports news

Show more

Terms of Service Privacy Policy Cookle Policy Ads into More --- © 2021 Twitter, Inc.

f 🔰 (ơ) Find us: @LSGRWatershed or Isgr_watershed



LSGR STAKEHOLDER INFORMATION

EXPLORE PROJECTS:

TECHNICAL RESOURCE PROGRAM DETAILS: content/uploads/2020/03/SCWP-Technical-

FEASIBILITY STUDY GUIDELINES: content/uploads/2019/09/Feasibility-Study-

CALL FOR PROJECTS DISTRICT PRESENTATION:

PROJECT APPLICATION PORTAL:

All Safe Clean Water Program documents can be found at:

safecleanwaterla.org





Get Involved! Share your ideas with us!

Sign up for Lower San Gabriel River Watershed Area Information and Events!

Community Outreach Ideas?

Project Ideas?

Partnership Ideas?



* Ohana VETS *

VISITUS AT: cleanwatervision.com

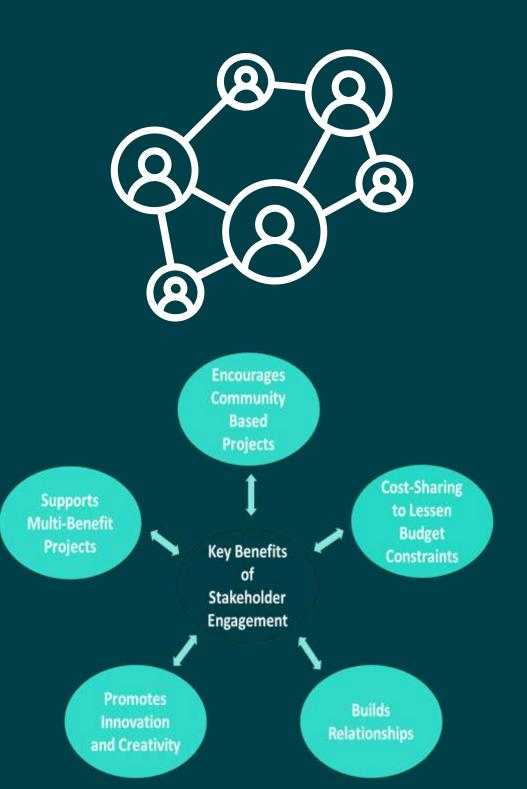
O'

Follow us on social media!



LSGR SOEP – POTENTIAL INTERESTED PARTIES

- Amigos de los Rios ullet
- Friends of the San Gabriel River ightarrow
- Los Cerritos Wetlands Stewardship \bullet
- Los Cerritos Wetlands Authority \bullet
- Los Cerritos Wetlands Land Trust
- Los Angeles Neighborhood Initiative ullet
- Lot to Spot ullet
- **River in Action** \bullet
- LA County Bike Coalition \bullet
- California State University Long Beach
- Cerritos College \bullet
- California Greenworks
- Watershed Council of Health
- Tree People



- Long Beach Conservation Corps
- Heal the Bay
- Campfire LA
- Workshop
- Korean Community Services
- Gateway Water Management Authority
- Governments
- Campuses
- Clubs
- Water Education for Latino Leaders Watershed Conservation Authority

- Central Basin MWD Purveyors Monthly

- Gateway Cities Council of
- ABC Unified School District and

 - Chambers of Commerce Service

CLEAN

LSGR SOEP – Active Tasks Summary

Utilizing the approved SOEP (v_July 2021) the Lower San Gabriel Watershed Coordinator will conduct the following activities:

Collaborate with Neighboring Watersheds Share Ideas/Information/Formats/Events 1.

- **Upper San Gabriel River** \checkmark
- **Rio Hondo** \checkmark
- ✓ Lower Los Angeles River
- Stakeholder & Community Outreach and Engagement utilizing the Draft Interested 2. Parties List (v_August 2021) to solicit input and feedback on the SOEP.
 - LSGR Virtual 1-hour Workshop with identified stakeholders (October 26, 2021)
 - LSGR / USGR / LLAR Virtual 1-hour Workshop with identified stakeholders
 - LSGR / Tree People Event for Disadvantaged Communities
- Local Stakeholder Education 3.
 - Concert in the Park Whitter August 13th at 6:00pm
 - Joint LSGR/LLAR educational opportunity at WRD's AI Robles Center in Pico Rivera (Early 2022)







Thank you to all who attended!

October 26, 2021 Presentation with **Project Example Survey Responses**

(25 Workshop Attendees)



SAFE CLEAN WATER PROGRAM and the **LOWER SAN GABRIEL RIVER** WATERSHED AREA

AGENDA



SAFE CLEAN WATER PROGRAM and LOWER SAN GABRIEL RIVER WATERSHED AREA

Overview Watershed Area Steering Committee

WATERSHED COORDINATOR

Who are we? How can we support you?

PROJECT EXAMPLES

Project #1 – Large-Scale Regional Project #2 – Small-Scale Nature Based

TECHNICAL RESOURCE PROGRAM

What is the TRP? Who can benefit from technical assistance?

Julian Juarez - LA County Flood Control District **Rob Beste** – Water Replenishment District **Kristen Ruffell** – LA County Sanitation Districts Stephen Scott – City of Long Beach Parks and Recreation **Dan Knapp** – Conservation Corps of Long Beach Adam Galia - Resident Mark Stanley – Rivers and Mountains Conservancy Gabrielle Weeks – Long Beach Coalition for a Safe Environment Alex Rojas – Central Basin Municipal Water District Mike O'Grady - Cerritos **Delfino Consunji -** Downey Lisa Ann Rapp – Lakewood, Vice Chair Melissa You – Long Beach, Chair Bernie Iniguez - Bellflower **Noe Negrete** – Santa Fe Springs Vicki Smith - Whittier

Kekoa Anderson – OhanaVets (Watershed Coordinator, non-voting)

LSGR WATERSHED AREA **STEERING COMMITTEE**

Regional Program funds for the Watershed Area are programmed by the Watershed Area Steering Committee comprised of local stakeholders from agencies, municipalities, and community members from within the Watershed Area.



Meets 2nd Tuesday each month at 10:00 a.m. www.safecleanwaterla.org



LSGR WATERSHED COORDINATOR is OhanaVets:

Each of the 9 watersheds has an assigned Watershed Coordinator or team of Coordinators (depending on watershed size)

Solicit & Support New Projects

Identify parties with project ideas & connect them with the Technical Resources Program

Community Engagement


Gather input on community needs that SCW projects can help fulfill

Educate the public about SCWP projects in their communities



Public Education

Inform community members about how they can voice their input



HOW WE CAN SUPPORT YOU:

- Help identify a public agency to "own" the project
- Provide guidance on applying for technical resource funding and on effectively engaging the community with a project concept
- Help identify cost-share partners

Guide you in developing a project concept





LSGR – SCWP FUNDED PROJECTS

East Los Angeles Montebel	Temple Ave								
Huntington Park Gage Ave	Mhittier	No.	Project Name	Location	ВМР Туре	Funding Year	Capital Cost	Measure W Funding Requested	Cost Share
ScLower, Los Angeles River	Pente H		Adventure Park Multi-Benefit Stormwater Capture	Unincorp. County Area of Whittier	Diversion to Sanitary Sewer	20-21	\$28.5M	\$13.5M*	\$15M
Lynwood	Lower San Gabriel River Norwalk Rosecrans Ava		Bellflower Simms Park Stormwater Capture	Bellflower	Treatment Facility	21-22	\$18.7M	\$2.1M*	\$5.6M
	a Blvd	3	Caruthers Park	Bellflower	Infiltration Facility	20-21	0	\$855K	\$13M
	Cerritos Buena Park Fullerton	Ø	Hermosillo Park	Norwalk	Infiltration Facility	20-21	\$20.1M	\$20.1M	\$O
5 kewood 2		(5)	Bolivar Park	Lakewood	Infiltration Facility	20-21	\$11M	\$1.3M	\$11M
were a	Valker Anaheim	6	Mayfair Park	Lakewood	Treatment Facility	20-21	\$14.4M	\$1.3M	\$15M
	9 Cerritos Ave		Cerritos Sports Complex	Cerritos	Treatment Facility	21-22	\$26.2M	\$2.4M	\$0
Long Beach	Chapman Ave Garden Grove	(8)	Skylinks Golf Course at Wardlow Stormwater Capture Project	Long Beach	Treatment Facility	20-21	\$10.5M	\$10.5M	\$0
	Sunset Beach	٥	El Dorado Regional Project	Long Beach	Treatment Facility	20-21	\$11.8M	\$3.0	\$100k
	ни								

INFRASTRUCTURE PROJECT EXAMPLE SKYLINKS MULTI-BENEFIT STORMWATER CAPTURE PROJECT

A multi-benefit stormwater capture project located at Skylinks Golf Course in Long Beach.

FUNDED IN: 2020 AMOUNT: \$10.5 Million (Design & **Construction**) **PROJECT LEAD: City of Long Beach** WATERSHED: Lower San Gabriel River

PROJECT FEATURES:

- Infiltration gallery beneath park \bullet
- Captures water and recharge \bullet groundwater aquifer
- Creates new active park space and • landscaping
- Provides greening benefits
- Signage providing educational information

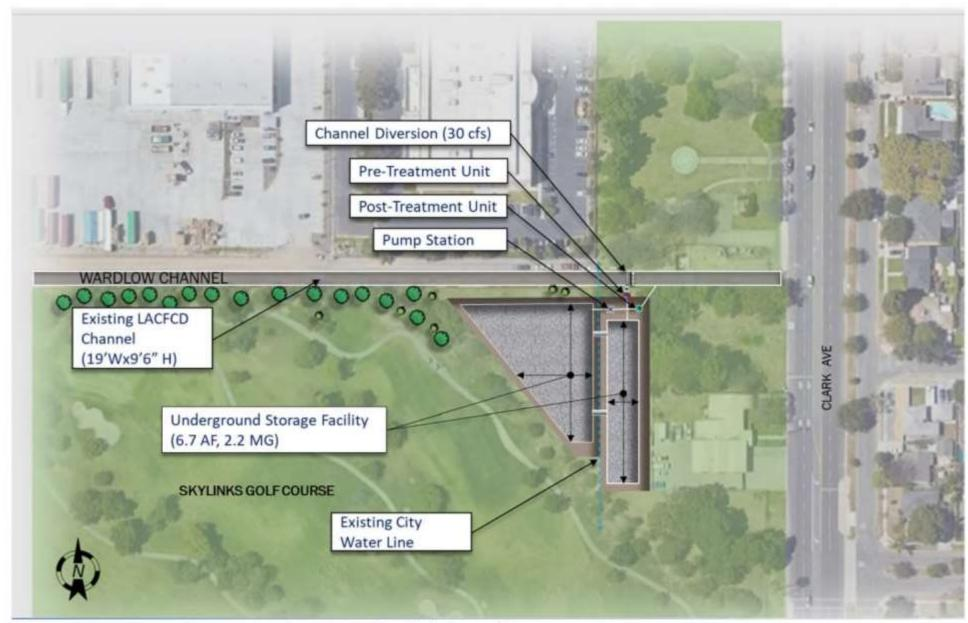


Figure Conceptual layout configuration for Skylinks Golf Course project.



 What do you like about this REGIONAL project?
What don't you like about it?



SURVEY RESULTS FROM ATTENDEES!

SURVEY QUESTIONS/RESULTS ABOUT THE LARGE-SCALE REGIONAL PROJECT EXAMPLE - SKYLINKS

1.What do you like about this REGIONAL project at SKYLINKS?

RESPONSES:

helps with water quality issues

Multi-benefits (water quality, community benefits, etc.)

Great example of a multi-benefit project with both water quality as well as community benefits!

Captures dry and wet weather flows, treats run-off, includes many elements including nature based solutions, park use

regional project, nature-based solutions, community elements. Think projects infiltrate, which is great Scale

2.What don't you like about it?

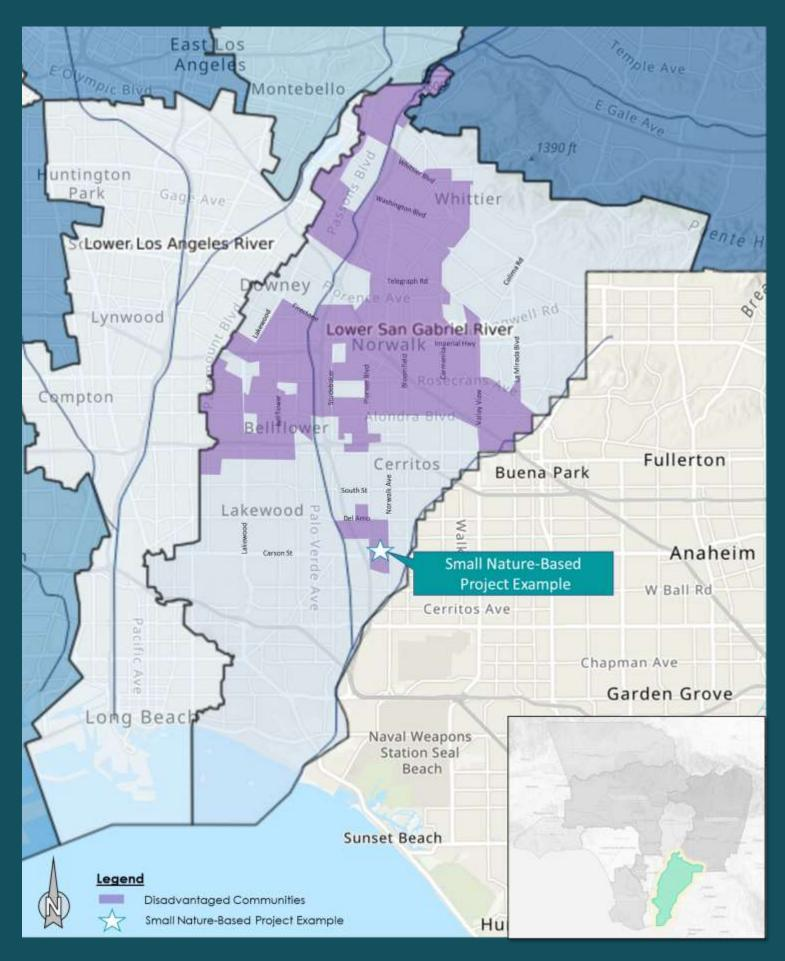
RESPONSES:

Multi benefit projects that also provide habit for rare and endangered species are my favorite projects

High design and construction costs

Would dam on Wardlow channel restrict water movement all times of year? would this impact any in-channel benefits?





SMALL NATURE-BASED PROJECT EXAMPLE: Hawaiian Gardens Urban Trail/Park Improvements

PROJECT LEAD: City of Hawaiian Gardens WATERSHED: Lower San Gabriel River

PROJECT FEATURES:

- Creation of public open space \bullet
- Create habitat for native plants and animals \bullet
- Increase reliability and quality of local water supply with application of infiltration and treatment of runoff
- Climate change adaption ullet
- Greenhouse gas reduction \bullet
- Carbon sequestration through ambitious landscaping •

SMALL NATURE-BASED PROJECT EXAMPLE: Toolbox Development

Street Trees

Adding street trees creates a buffer between the sidewalk and the road. improves aesthetics, and provides refuge from the sun as people walk, roll, rest, or wait for transit. Street trees also counter the Urban Heat Island Effect, capture and slow rainfall, and improve air quality.





Curb Extensions

Curb extensions can be located at intersections or midblock, decreasing the overall width of the roadway or turning radii, encouraging slower speeds, and giving pedestrians more time to cross the street. Curb extensions can be planted with drought tolerant landscape, bioretention or biofiltration planters, and swales.



Ø

Drought Tolerant Landscape

Drought tolerant plant selection is key in our Mediterranean climate because drought tolerant plants demand less maintenance and irrigation. A drought tolerant plant palette can be developed in conjunction with native plant species to promote biodiversity.





Open Space

Turning extra right-of-way into open space can be great both for the community and for the environment. Small parks provide opportunities for recreation and social events and can help with groundwater infiltration reducing the Urban Heat Island Effect.



Bioretention Planters

Bioretention planters are stormwater infiltration areas constructed with walled vertical sides, a flat bottom area, and a large surface capacity to capture, treat, and manage stormwater runoff from the street. Bioretention planters can be implemented nearly anywhere in the right-of-way, including in the parkway, in medians, or along the property line.



Biofiltration Planters

Biofiltration planters are stormwater areas constructed with an impermeable base and supporting infrastructure that collect water, filter runoff downward through soil media, and channel treated runoff through an underdrain pipe. These planters provide water quality treatment and reduce runoff volumes.



...

Swales

Swales are shallow, vegetated, landscape depressions with sloped sides. They are designed to capture, treat, and infiltrate stormwater runoff as it moves downstream. Swales can handle low to moderate flows of runoff. Swales are commonly implemented on neighborhood or residential streets, medians, roundabouts, or other unused right-of-way areas.



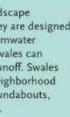
Landscaped Median

Landscape medians serve as a division of vehicular traffic while also providing substantial benefits, such as screening and noise dampening. Landscape medians also help soften the streetscape, contribute to the urban tree canopy, and promote biodiversity through native and drought-tolerant understory plants.



Parkways

Parkways are the area of sidewalk between the pedestrian walkway and the street. They provide planting area for street trees and understory planting. Parkways can be combined with stormwater facilities to capture, treat, and convey runoff. Parkways also provide a buffer between pedestrians and vehicular traffic.









1. What do you like about this SMALL, NATURE-BASED project?

2. What don't you like about it?



SURVEY QUESTIONS/RESULTS ABOUT THE SMALLER-SCALE NATURE-BASED PROJECT EXAM

1.What **do you like** about the smaller-scale, nature-based Hawaiian Gardens project?

RESPONSES:

NBS (nature-based solutions)

Good features, not costly

Flexible and grounded in the community

Use of otherwise wasted space for community benefit.

Beautifies the area so community members can enjoy the space more

I think these are great projects to leverage local assets into benefits

I like how many dynamic designs there were, the increased accessibility, and use of greywater as well as creating new recreational o

These small projects are great since there are many cities that don't have large areas available

Community driven, nature based, multiple benefits and very visable.

Very habitat focused, love that it includes native plants etc. but also community benefits like a playground

exciting to see project in Hawaiian gardens; like project's bioswale concepts and community benefits

community benefits and NBS (nature-based solutions)

2.What don't you like about them?

RESPONSES:

NO filtration/treatment

Not enough options possibly

Concerned project spaces may become homeless encampments.

nothing that I can see

i really liked this project

Again, not the volume of water as a large regional project. however people will probably embrace the more visable nature based project.

Not so much a dislike but it would be cool if there could be some person-to-person educational components like nature walks or bird

some that are sized for a certain age group, like elementary school students. Hands on or person to person learning are better than st

Wondering if there's a way to restore more of the river in the section. seems like proposal reduces open chanel, and more elements great.

does it have a local champion?

IPLE - HAWAIIAN GARDENS
pportunities
jects
d watching walks led by an expert. Or atic signs
are underground. More habitat would be

GETTING HELP WITH A STORMWATER IDEA IN THE LSGR

FROM THE TECHNICAL RESOURCES PROGRAM



Cleanwatervision.com



OVERVIEW:

PURPOSE

Provides Technical Assistance Teams (TATs) to assist applicants with completing a Feasibility Study for a multi-benefit stormwater or urban runoff capture projects

WHO CAN APPLY?

Persons or organizations that do not have the necessary technical resources or capabilities to develop a Feasibility Study on their own

NOTE:

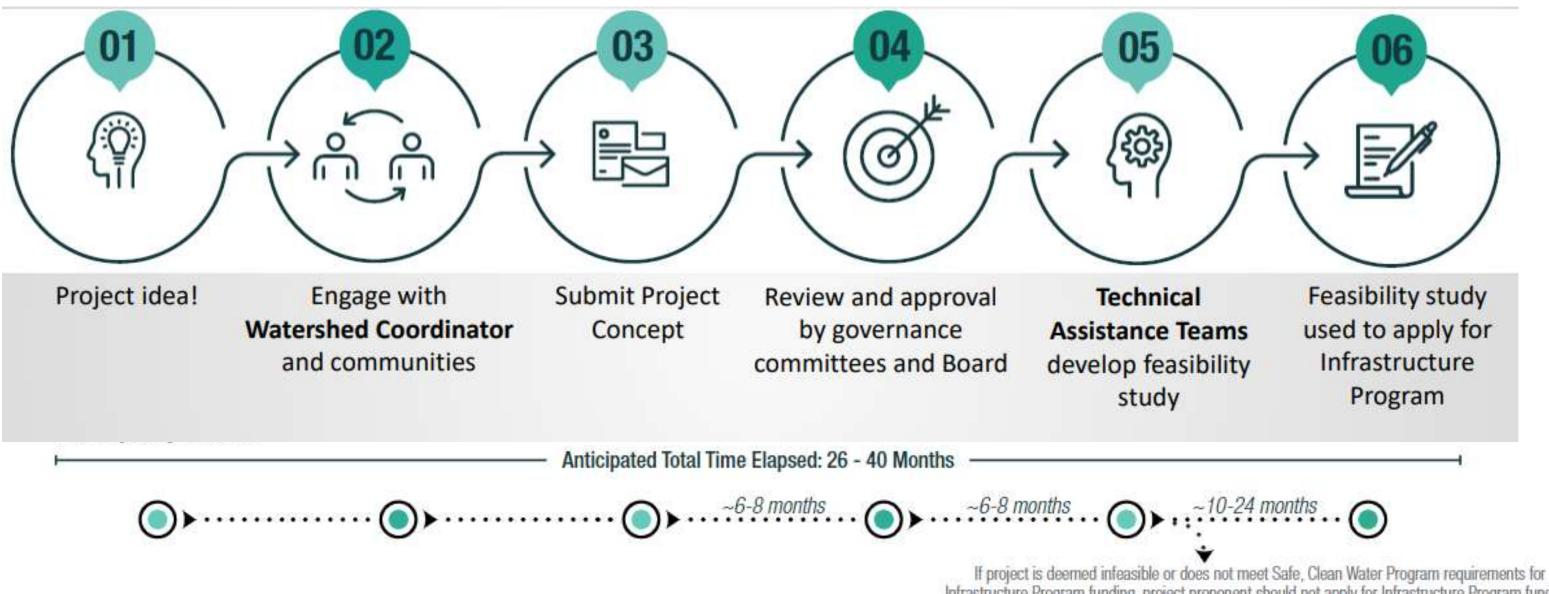
Qualifying for technical assistance does not guarantee receiving SCWP funding for the Infrastructure Program. The funding is provided to the Technical Assistance Team assigned to do the Feasibility Study, not to the project applicant.

WHAT IS IT?

A team of technical experts who will conduct a feasibility study of the project concept (valued at \$300k)

NEXT APPLICATION DEADLINE FOR FY 23-24: July 31st, 2022

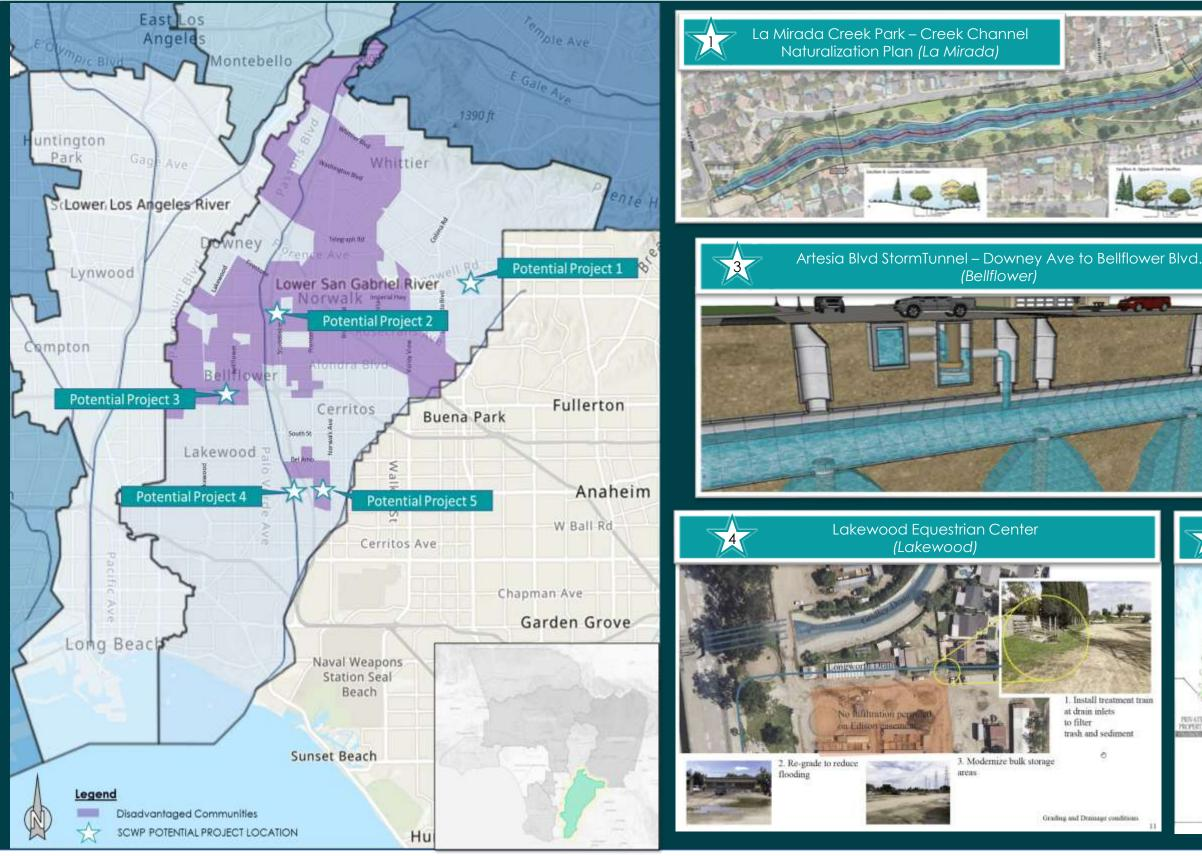
THE TRP PROCESS:



Infrastructure Program funding, project proponent should not apply for Infrastructure Program funding.



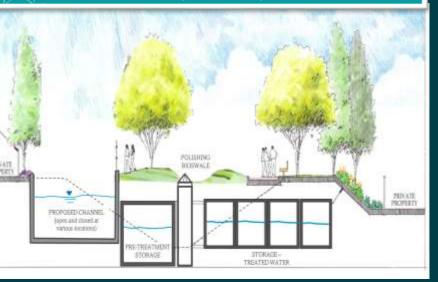
LSGR – POTENTIAL PROJECTS/CONCEPTS







Hawaiian Gardens Urban Trail/Park Improvement 5 (Lakewood)







QUESTIONS ?

