Regional Oversight Committee



Meeting Minutes:

Thursday, January 30, 2020 2:00pm - 4:00pm Los Angeles County Public Works 900 South Fremont Ave. Alhambra, CA 91803

Attendees

Committee Members Present:

Maria Mehranian (Cordoba Corp.)
Diana Tang (City of Long Beach)
Kristine Guerrero (League of Cities)
Belinda Faustinos (Nature For All)
Shelley Luce (Heal the Bay)
Lauren Ahkiam (LAANE)
Elva Yanez (Prevention Institute)

Charles Trevino (Upper San Gabriel Valley Municipal Water District) Irma Munoz* (LA Regional Water Quality Control Board Carl Blum* (LA County Flood Control District)

Committee Members Absent:

Barbara Romero (City of Los Angeles)

See attached sign-in sheet for full list of attendees

1. Welcome and Introductions

Shelley Luce welcomed the committee members. All committee members make self-introductions.

2. Approval of October 28, 2019 meeting minutes

The Los Angeles County Flood Control District (District) provided a copy of the posted draft meeting minutes from the previous meeting. Belinda Faustinos made a motion to approve the minutes. Lauren Ahkiam seconded the motion and the minutes were approved unanimously.

3. Public Comment Period

No public comment.

4. Committee Member and District Updates

Matthew Frary (District) provided a summary of the General Income-based Tax Reduction Program, other tax relief programs and status, collection of revenue to date, Regional Program updates, Watershed Area and Scoring Committee activities, and tools that WASCs would utilize in the coming weeks. Additional updates on the status

^{*}Non-voting members

Regional Oversight Committee



of Transfer Agreements, Watershed Coordinator RFSQ, WHAM Working Group, and Stormwater Education Program development were also included.

Ms. Mehranian asked is the forecast for the revenue had been provided. Mr. Frary replied the forecast would be done on an annual basis and the current estimates are available online.

Ms. Faustinos asked how the General Income-based Tax Reduction Program was advertised and the extent of the outreach that had occurred. Mr. Frary replied that the Safe, Clean Water Website and eblasts have detailed the new program and that additional willing parties, including other members in the committee, were expected to aid in the outreach efforts once it is adopted next month.

Ms. Munoz inquired about amount of the Credit Program applications received and Mr. Frary reiterated the count to date (14).

Ms. Faustinos asked if the Scoring Committee comments would be available on the Project Module online tool and if all applicants would be presenting at the WASC meetings. Mr. Frary explained the status of the Scoring Committee, that the meeting notes from the Scoring Committee contain the pertinent notes for the scored projects (see project rubric sheets), and that all year-one applicants with completed applications would be presenting to their respective WASCs.

Ms. Crosson asked if the SIP Planning tool that was previewed would be available for the WASCs to utilize. Mr. Frary confirmed the tool would be used to facilitate the SIP discussion and District staff would aid in that discussion.

Ms. Ahkiam noted that the Project Module would need additional clarification to be able to adjust in future submission cycles. Mr. Frary acknowledged the District's intent to continue to improve the module and cited the example of incorporating better financial breakdowns/details of expenditures over 5 years in the next edition of the tool. Also, the lessons learned from the Scoring Committee will be valuable and can be shared once they are available.

5. Ex Parte Communication Disclosures

Belinda Faustinos, Lauren Ahkiam, and Shelley Luce attended an Our Water LA meeting where Safe, Clean Water Program was discussed. Liz Crosson discussed the SCW Program with LA City departments.

6. Summary of Submissions received during first Call for Projects

Matt Frary gave an overview of the projects submitted to the Regional Program. The committee had questions and comments about the status of certain projects, the examination process used by the WASCs, the specifics to the Technical Resources Program, the Regional Program subprograms and funding split between the

Regional Oversight Committee



Infrastructure, Technical Resources, and Scientific Studies Programs. Mr. Frary pointed to and elaborated on existing program language, guidance, and direction intended to facilitate this unique first cycle of evaluations.

7. Summary of watershed context presentation provided to WASCs

Mike Antos led a discussion summarizing Stantec's role regarding regional coordination and preparing the WASCs with information for watershed-specific priorities and considerations. He presented an online map tool as the backdrop for discussion and decision making for the WASCs.

Ms. Munoz noted concern about what entity would be engaging the community. Mr. Antos responded that the future Watershed Coordinator positions would be the support for technical and community outreach once they are established for each watershed.

Ms. Faustinos noted that stakeholder engagement and engaging community members are different concepts. Mr. Frary responded that the Watershed Coordinator would support engaging the community as well as identifying concepts for projects.

The committee asked for additional GIS layers such as completed projects, localized flooding points, and tree canopy to be added to the online map tool. Mr. Antos noted that he would work with the District to bring in additional and available data sets based on the recommendations provided by the WASCs and ROC for potential future incorporation and use.

Ms. Munoz noted the importance of working closely with Water Board staff to ensure projects funded helped address maximum water quality compliance.

8. Discussion of benefits to disadvantaged communities

Mike Antos led a discussion describing the complexity of defining and calculating benefits to disadvantaged communities. General guidance for how attributing and tracking benefit in alignment with current ordinance language was presented.

The committee expressed concerns about the ratio of 110% funding for disadvantaged communities being calculated based on the entire project funding amount. Members discussed the value of considering alternate methods, the need for additional criteria for assigning benefits to disadvantaged communities, and the desire to further shape this process, potentially through additional discussion or a working group.

Ms. Luce stated that she would work with Mr. Frary and Mr. Antos for further guidance.

9. Public Comment Period

No public comment.

Regional Oversight Committee



10. Voting Items

None

11. Items for Next Agenda

Some potential discussion items for the next agenda included measuring the success of the Credit Program, follow-up on calculating benefits to a disadvantaged community, the draft transfer agreements, how insight from the RWQCB could be incorporated, and how the SCW program will be evaluated overall.

12. Meeting Adjourned

Shelley Luce thanked the committee members and public for their time and participation and adjourned the meeting.

Regional Oversight Committee Meeting COMMITTEE MEMBER SIGN-IN



	Municipality/		
Member Name	Organization	Email Address	Signature
Diana Tang	City of Long Beach	Diana.Tang@longbeach.gov	
Barbara Romero	City of Los Angeles	barbara.romero@lacity.org; riki.esquer@lacity.org	
Maria Mehranian	Cordoba / Former RWQCB Chair	mmehranian@cordobacorp.com	
Carl Blum	Flood Control District	clblum@pacbell.net	Can Deery
Shelley Luce	Heal the Bay	sluce@healthebay.org	
Lauren Ahkiam	LAANE	lahkiam@laane.org	
Irma Munoz	LARWQCB	irma.munoz@mujeresdelatierra.org	
Kristine Guerrero	League of Cities	kguerrero@cacities.org	·
Belinda Faustinos	Nature For All	belinda@lanatureforall.org	//
Elva Yanez	Prevention Institute	elva@preventioninstitute.org	ellay ?
Charles Trevino	Upper San Gabriel Valley MWD	cmtwater@yahoo.com	M. L.
Andre Havits	C. ty of L.A.	andre harris 6 LACituse	9
•			
		•	

Regional Oversight Committee



PUBLIC SIGN-IN

First Name	Last Name	Municipality/Organization	Email Address
Pacto	Dela Gruz. Pérez	Myjery de la Tiena	pollagruz @ nujeresdelatiena ora
KATHLEEN	MCGOWAN	M CGOLL AN COUNTY	MCGOLLAN CONSULTING KATHUELD O MCGOLLAN CONSULTY
2 much	Purch	RWQCB-LA	Renee Rude Contrabogners. Ca gov
Puny Machine	Namp		LAMA NOW Men Brade Bornel, Co. En
ALEX	562524	HDR	ALEX. YESCAS GRONING.COM
Arthur	Chica	Comer	enthus a certel an
19	Dash	Cerrell 95500	hal a cerrellon
COTTANT EXONE	CHANG	HONE	Manua. duy laly ou
10m Lade	Love	USCUMMÜD	ton a vo cumud wa
VIK Beere	Court Baby		Valore Or we carlows
Shag Thornbury	MARINE L	NSP	Shea thornbung to was
Mile	Mon	They tec	Why Also Sare or







Disadvantaged Communities Visioning Workshop December 3-5, 2014

> Recommendations January 31, 2015

> > FIRST

Inclusiveness & Sensitivity

Words Matter

"Dacks"

Strengths and Needs

Empowering voices / giving access

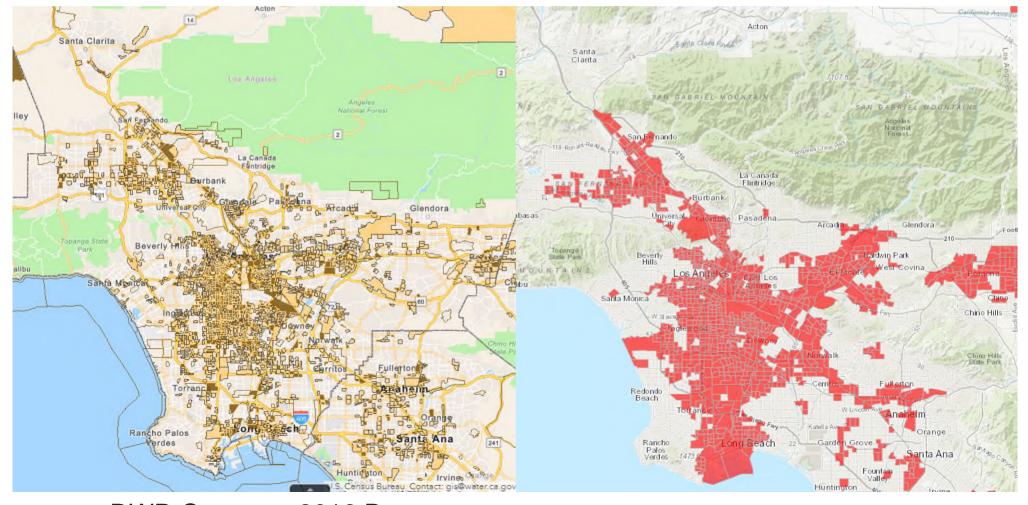
People make communities

California Policies

State Policies for identifying disadvantaged communities

Water Code - MHI

SB535 - CalEnviroScreen



DWR Current - 2016 Data

CES3.0 Current - June 2018

CalEnviroScreen 3.0 Indicators

Pollution Burden Exposure:

- Air Quality Ozone
- Air Quality PM2.5
- Diesel particulate matter
- drinking water contaminants
- pesticide use
- toxic releases from facilities
- traffic density

Pollution Burden Environmental Effects:

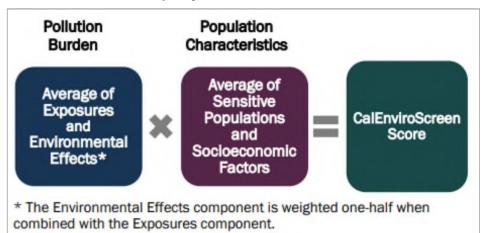
- Cleanup Sites
- groundwater threats
- hazardous waste generators and facilities
- impaired water bodies
- solid waste sites and facilities

Population Characteristics

- Asthma
- Cardiovascular Disease
- Low Birth Weight Infants

Socioeconomic Factors

- Educational Attainment
- Housing burdened low income households
- Linguistic isolation
- Poverty
- Unemployment



Early thinking: Projects in Census tracts

Figure 10-1: DAC area within Marsh Park Phase II Project boundaries Figure 10-3: DAC area adjacent to the South Gardena Recycled Water Pipeline Project Marsh Park, Phase II boundary Disadvantaged Community* Project Soundary Disablastaged Community* Figure 10-4: DAC area within Vermont Stormwater Capture and Green Street Project boundaries "Charitantaged Communities are based on data from the 2009-2010 American Roosevelt Memorial Furb Caronavirly Survey, and is 80% of the California median household income. 2086-2010 American gr, and in 80% of the household inserte. Project boundary Disadvantaged Community*

"Disablastaged Communities are based on data from the 2000-2010 American Community Survey, and is 80% of the California median household income.

Six "Pilot Projects"


Studies funded via DWR Prop 84 regional assistance grants


CWH among them, along with Coachella, Imperial, Oakland, Inyo/Mono, etc.

Synchronized effort by Alcanza for RMC

Shared conclusion: funding for projects without funding for engagement leads to unwanted / unhelpful projects

Visioning workshop developed next steps statewide





State of California

Prop 1 – Disadvantaged Community

Involvement Program

"Ensuring Involvement"

Overcoming we know what they need...

A set-aside within IRWM program for community engagement

 Watershed Coordinators are the closest analog in SCWP

DACIP is underway in GLAC region, a Needs Assessment Task kicks off in March.

SCWP and DACIP will synchronize as much as possible



Santa Ana River Watershed
COMMUNITY

An Ethnographic

Strengths and Needs Assessment

Safe, Clean Water Program Policy Language

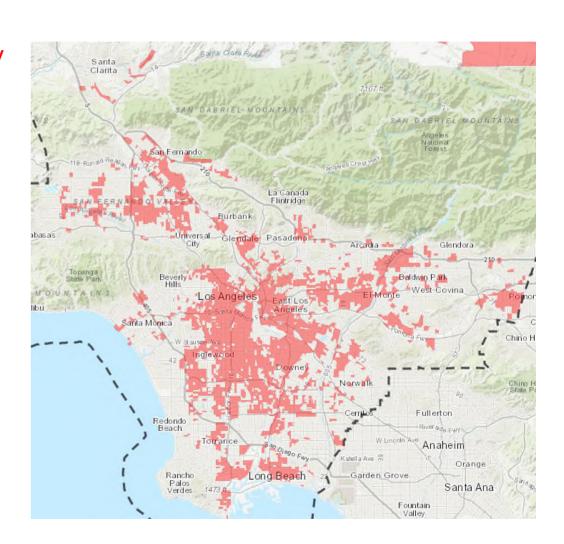
Disadvantaged Community Definitions in SCWP

16.03(H) – Disadvantaged Community

 means a Census Block Group that has an annual median household income of less than eighty percent (80%) of the Statewide annual median household income (as defined in Water Code section 79505.5).

16.03(I) – Disadvantaged Community Benefit

 means a Water Quality Benefit, Water Supply Benefit, and/or Community Investment Benefit located in a DAC or providing benefits directly to a DAC population



Safe, Clean Water Program Policy Language

Language in SCWP Implementation Ordinance

18.04(J) – Program Goals

 Provide DAC Benefits, including Regional Program infrastructure investments, that are not less than one hundred and ten percent (110%) of the ratio of the DAC population to the total population in each Watershed Area.

18.04(K) – Program Goals

 Provide Regional Program infrastructure funds benefitting each Municipality in proportion to the funds generated within their jurisdiction, after accounting for allocation of the one hundred and ten percent (110%) return to DACs, to the extent feasible. Safe, Clean Water Program Policy Language

Language in SCWP Implementation Ordinance

18.05(C)1a - District Program Educational Programs

 Public education and community engagement Programs throughout the District, including a sustained education and engagement Program for disadvantaged communities;

18.05(C)3 – District Program Educational Programs

 These Programs will be implemented throughout the District with special attention to the needs of DACs.

18.07(B)2c – Regional Program Stormwater Investment Plans

Funding for Projects that provide DAC Benefits shall not be less than one hundred and ten percent (110%) of the ratio of the DAC population to the total population in each Watershed Area. To facilitate compliance with this requirement, the District will work with stakeholders and Watershed Coordinator(s) to utilize existing tools to identify high-priority geographies for water-quality improvement projects and other projects that create DAC Benefits within DACs, to help inform WASCs as they consider project recommendations;

Safe, Clean Water Program Policy Language

Language in SCWP Implementation Ordinance

18.07(B)2d – Regional Program Implementation

 Each Municipality shall receive benefits in proportion to the funds generated within their jurisdiction, after accounting for allocation of the one hundred ten percent (110%) return to DACs, to the event feasible, to be evaluated annually over a rolling five (5) year period;

18.07(D)3c(5) - Watershed Coordinators Technical Resource Program

 Conduct community outreach to diverse communities, with an emphasis on disadvantaged communities;

18.07(F)3j - Watershed Coordinator quarterly reporting

 A summary of the outreach activities to DACs and expenditures that achieve DAC benefit.

110% Calculation

A project claiming benefits to a disadvantaged community



Must explain in proposal and during presentation to WASC



If WASC concurs and project added to SIP and draft 110% calculation



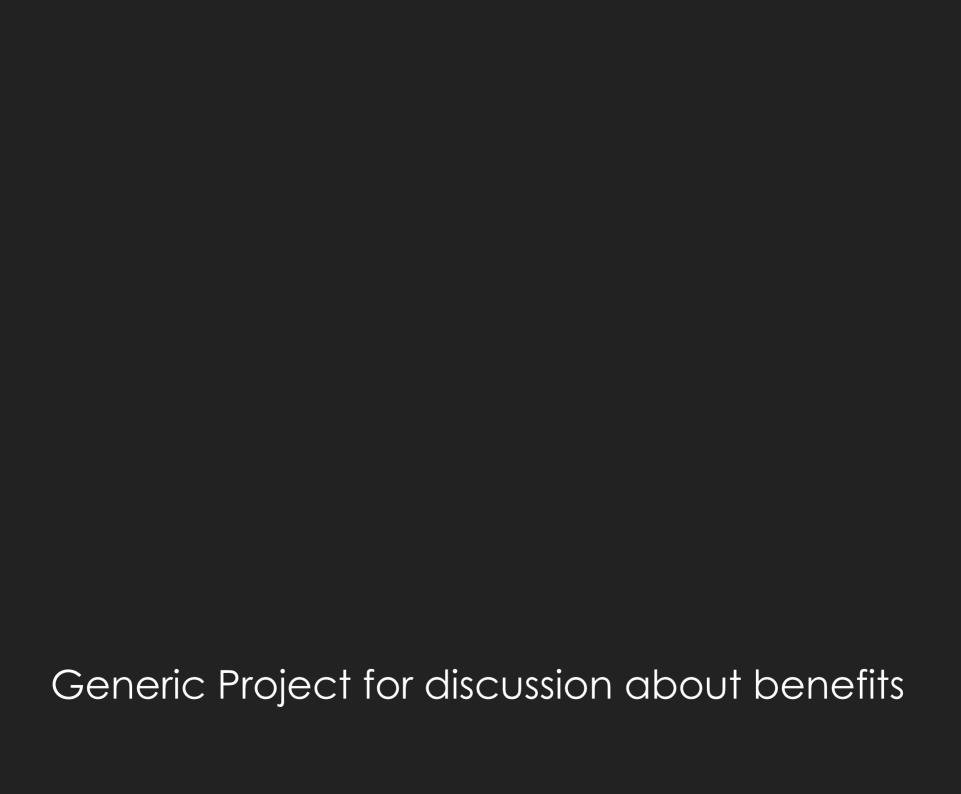
100% of SCWP funding allocated to the project is counted in the 110% calculation.



And Supervisors adopt SIP



And ROC concurs and provides SIP to Supervisors



Generic Example Project

Project Need:

- Disadvantaged Community block group
- 40-acre suburban drainage area with no storm sewers
 - all surface flow in roadways
 - local flooding during storms
- Tributary to streams with multiple TMDLs for nonpoint source pollution.
- Good infiltration to drinking water aquifer
- Insufficient parks per population

Generic Example Project

Project Component	Benefit	Budget	Which benefits are direct ones?
Grey capture, treat, infiltrate	20 afy treated and infiltrated	\$6 million	Jobs during
Green capture, treat, infiltrate	2 afy treated and infiltrated, urban greening	\$2 million	construction?
Alley to green pocket park, amenities	6 afy treated, infiltrated, greening, rehab open space	\$2 million	Educational materials in pocket park?
Total	28 afy treated, infiltrated, greening, new open space	\$10 million	What happens if the park is outside the block group, but the drainage area is within it?

Generic Example Project

Obvious direct benefits for the block group:

- Local flooding reduction
- Greening at the site of the project
- A new pocket park

Less obvious (direct?) benefits for the block group:

- Progress towards regulatory compliance for block group municipality or county
- Recharge to GW basin that in-part serves the block group

Hard to quantify (indirect?) benefits for the block group:

- Direct or indirect economic activity and jobs
- Property value (gentrification?)

Other Dimensions

Another policy dimension for consideration

Insufficient proposals for projects that benefit disadvantaged communities could constrain how much a WASC can allocate to other projects.

Eligible Projects	Funding Request	Disadvantaged Community Benefit?	Funding Allocated	Remaining
Project 1	\$3.2 million	Yes	\$3.2 million	\$0
Project 2	\$4.8 million	No	\$2,072,727	\$2,727,273
Project 3	\$2 million	No	\$2 million	\$0
Total	\$10 million		\$7,272,727	\$2,727,273

Generic WASC – \$10 million available 40% population in disadvantaged communities Therefore, \$4.4 million is 110% target

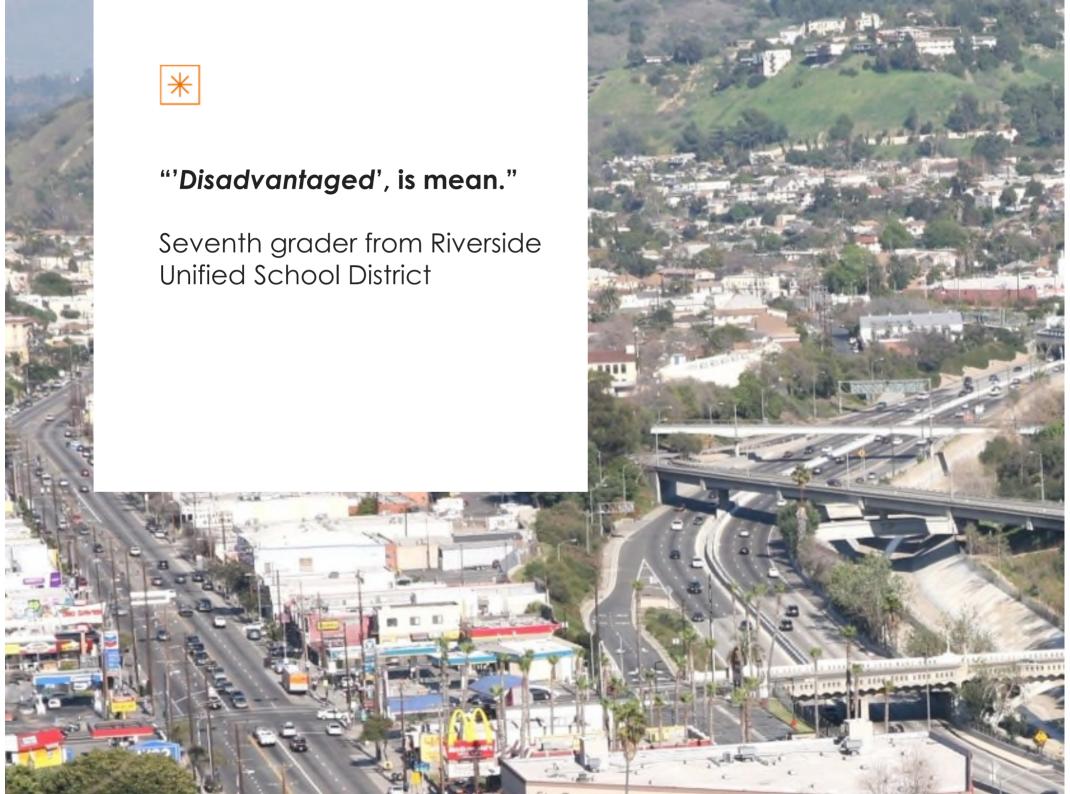
Questions and Discussion

Watershed Area	DAC Ratio*	Annual Funding Recommended for Projects that Benefit DACs
Central Santa Monica Bay	50%	\$8.3 M
Lower Los Angeles River	68%	\$8.2 M
Lower San Gabriel River	20%	\$3.1 M
North Santa Monica Bay	0%	\$0.0 M
Rio Hondo	35%	\$3.8 M
Santa Clara River	8%	\$0.4 M
South Santa Monica Bay	34%	\$5.9 M
Upper Los Angeles River	50%	\$18.1 M
Upper San Gabriel River	22%	\$3.9 M
Total		\$51.6 M

^{*} These figures are based on the 2016 US Census and will be updated periodically.

SCWP Digital Spatial Data Library

https://arcg.is/rbKfm



Regional Coordination of the Safe, Clean Water Program & Watershed Coordinators











Task 1: Develop (coordination of) Watershed Coordination

- Interviews with key stakeholders (complete, report pending)
- Identify & augment digital library tools (complete)
- Develop & document coordination program (underway)
- Technical Assistance outreach materials (underway)

Task 2: Support WASC and District with regional coordination

- Attend WASC meetings, support WASC and District (underway)
- WASC education (underway)
- Onboard selected Watershed Coordinators
- Convene monthly watershed coordinator meetings
- Develop leverage resource tracking tool

We are not interim watershed coordinators!







Mike Antos, Ph.D., ENV SP

Senior Integrated Water Management Specialist Social Scientist mike.antos@stantec.com 626-568-6080

- 2008-2015 Council for Watershed Health, Programs Director
- 2013-2016 Member of the Board, Coalition for our Water Future
- 2015-2016 CSU Northridge, Director of Center for Urban Water Resilience
- 2016-2019 Santa Ana Watershed Project Authority, Senior Watershed Manager

Tori Klug, P.E.

Environmental Engineer tori.klug@Stantec.com 626-568-6234

Jon Abelson, P.E., ENV SP

Civil Engineer / Project Manager jonathan.abelson@stantec.com 626-568-6090





Principals of Watershed Management



 Water, land, and the relationship between

- Water where it flows, regardless of political boundaries
- Interdependence
 - Resilience anywhere is resilience everywhere
- Inclusive of all communities
- Adaptive Management
 - Plan, implement, monitor, assess, repeat...









Watershed Coordination principles

Capacity Building

- Watershed education
- Information sharing
- Grant-writing / funding development


Facilitate partnerships

- Coordination among decision-makers, managers, and stakeholders
- Mediate conflicts
- *Situational awareness*

Watershed planning & assessment

- Project & program development
- Performance tracking









Watershed Coordinators in SCWP

- "Consultants" to Flood Control District
- Non-voting member(s) of the WASC
- Funded by Regional allocation in each Stormwater Investment Plan
- Part of Technical Resources Program

Table 2. Watershed Coordinator Breakdown

Watershed Area	Total Population*	Watershed Coordinators
Central Santa Monica Bay	1,757,708	2
Lower Los Angeles River	895,933	1
Lower San Gabriel River	903,045	1
North Santa Monica Bay	71,764	1
Rio Hondo	744,634	1
Santa Clara River	286,114	1
South Santa Monica Bay	1,003,438	1
Upper Los Angeles River	2,969,577	3
Upper San Gabriel River	1,015,552	1

Per the program, the number of WC listed is a minimum, a WASC could decide to fund additional positions

^{*}These figures are based on the 2016 US Census and will be updated periodically.







Watershed Coordinators in SCWP

Technical Resource:

- Work with TA teams to bring resources to applicants and projects
- Identify and help leverage non-SCWP funds

Project Development Facilitator:

- Daylight project concepts / opportunities
- Coordinate multi-party activities

Educator / Communicator:

- Provide stakeholder outreach education
- Convey community goals to decision-makers







Digital Spatial Resources Library

Map Tool:

https://arcg.is/rbKfm

Data Presentation:

https://arcg.is/0yvHC5









